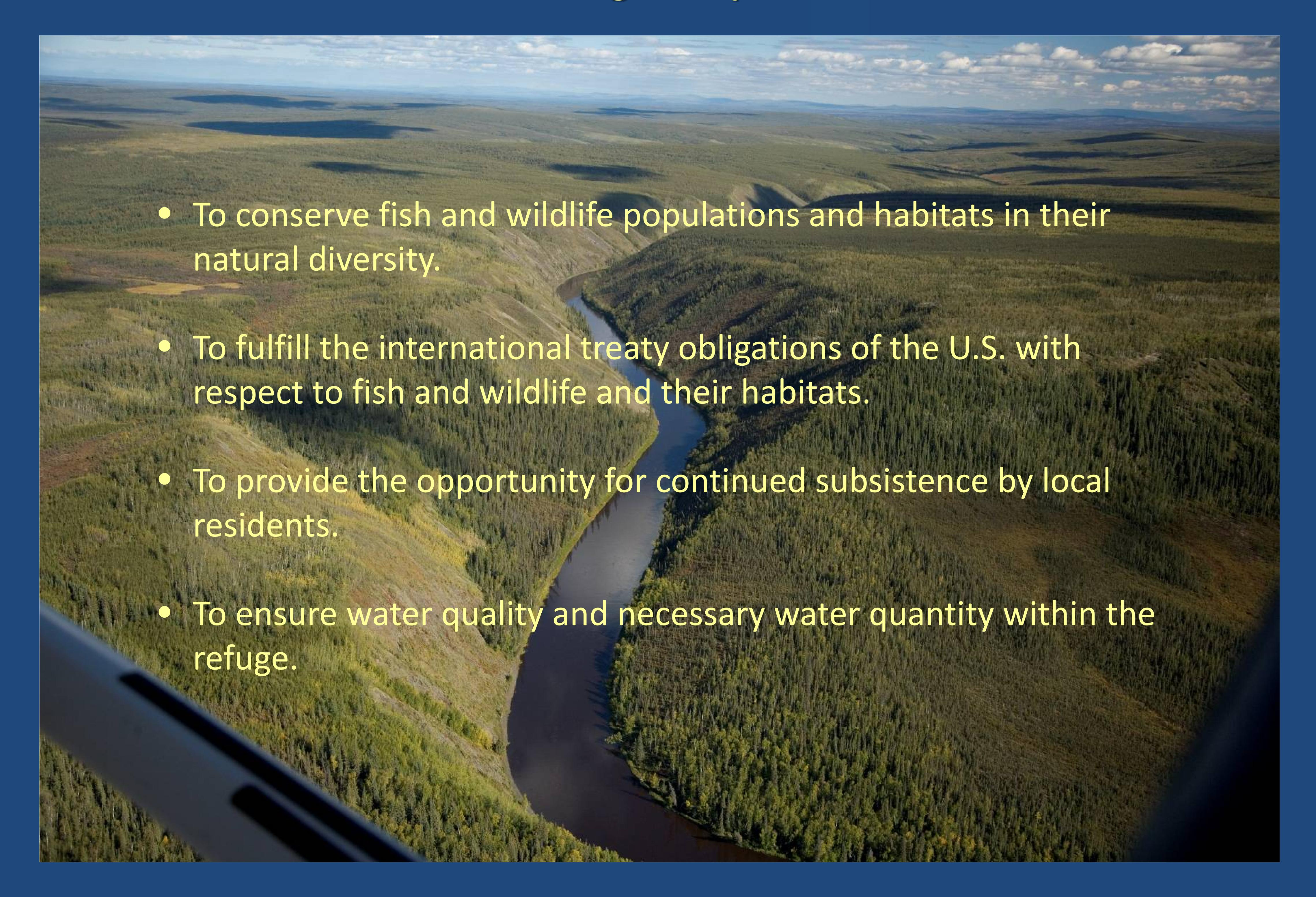
### Kanuti National Wildlife Refuge







#### Kanuti Refuge Purposes




### Ecology

The Koyukuk and Kanuti rivers support an abundance of connected wetlands.







## Salmon and Whitefish Resources on and near Kanuti NWR

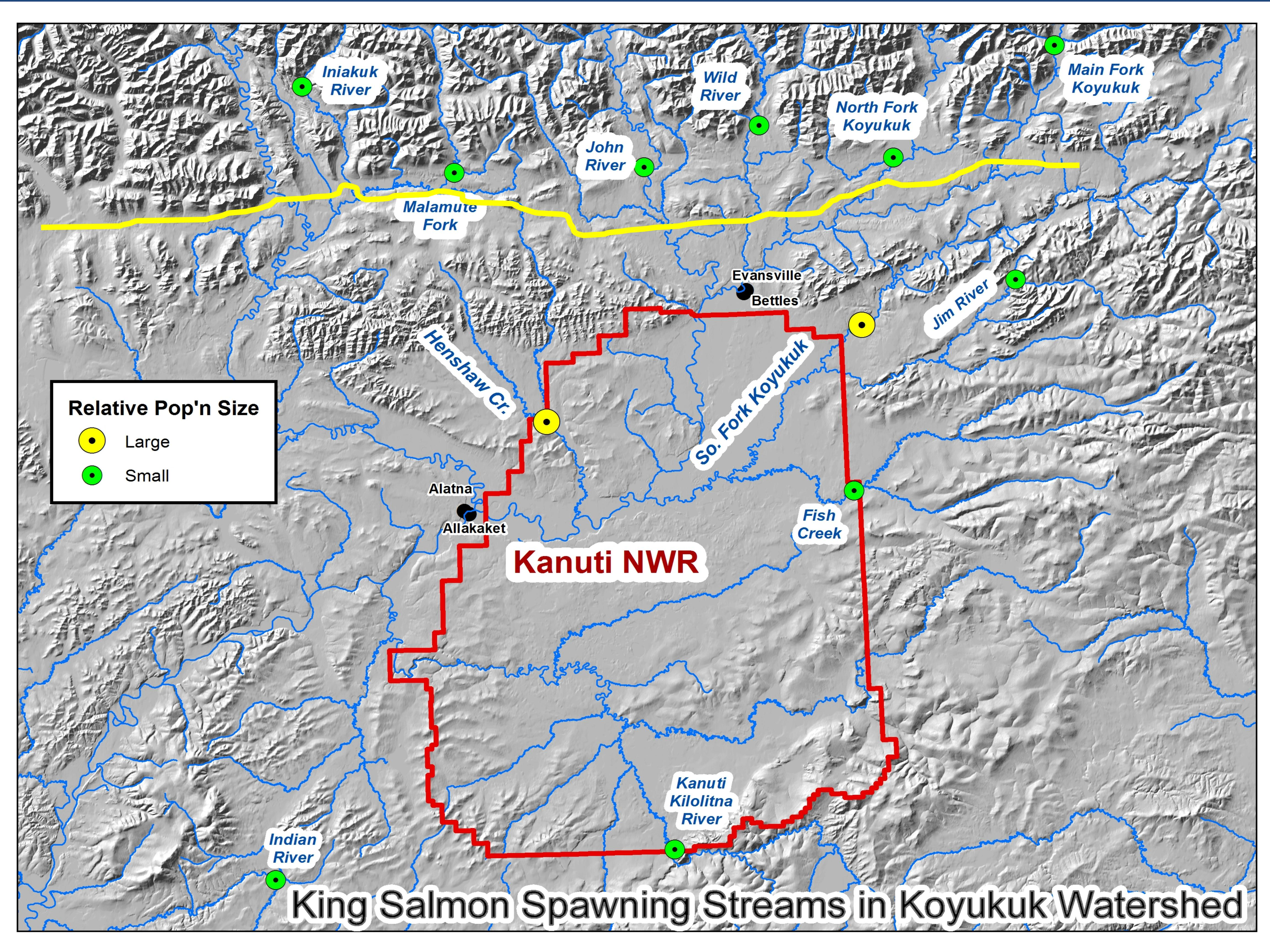


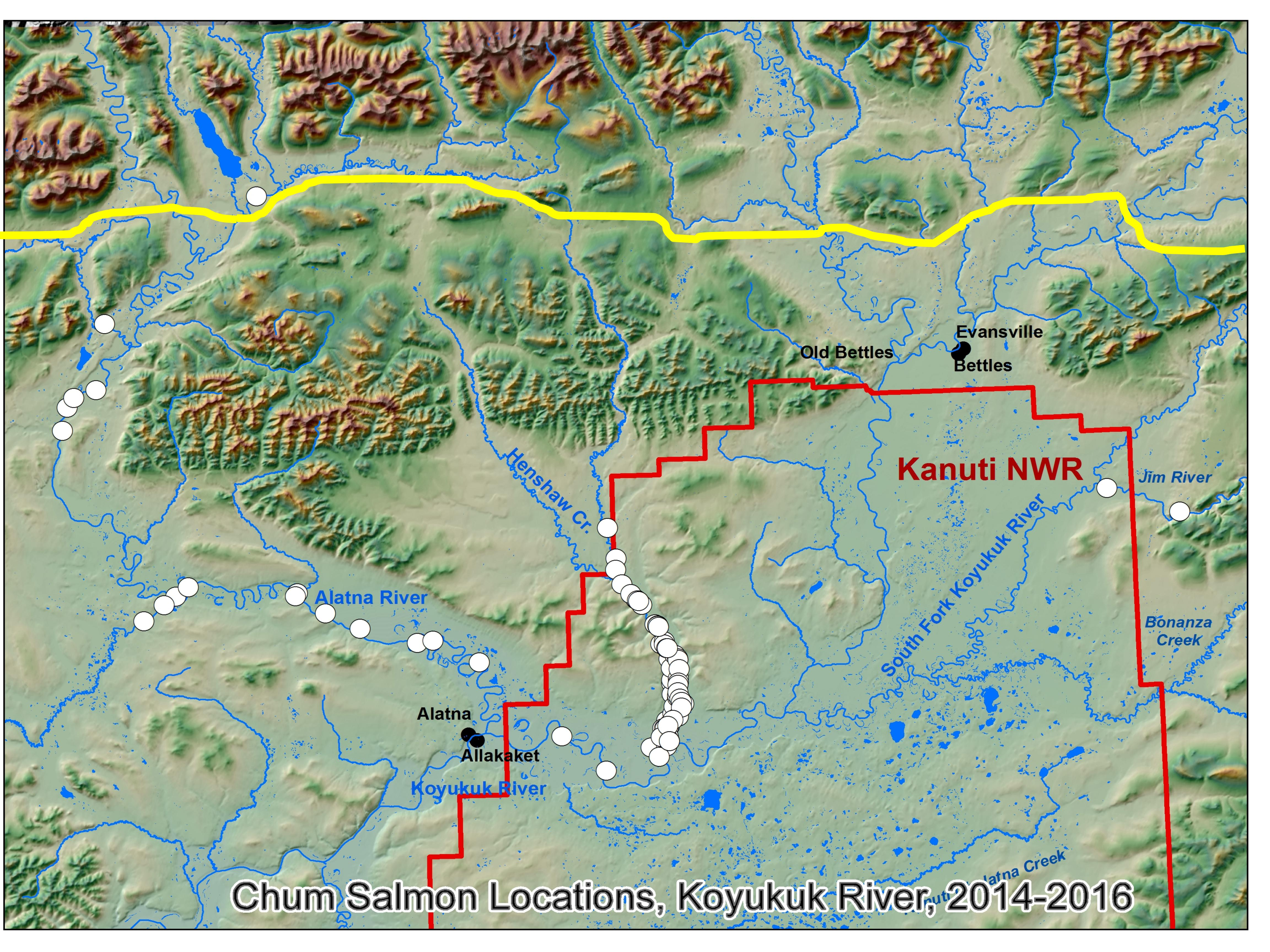




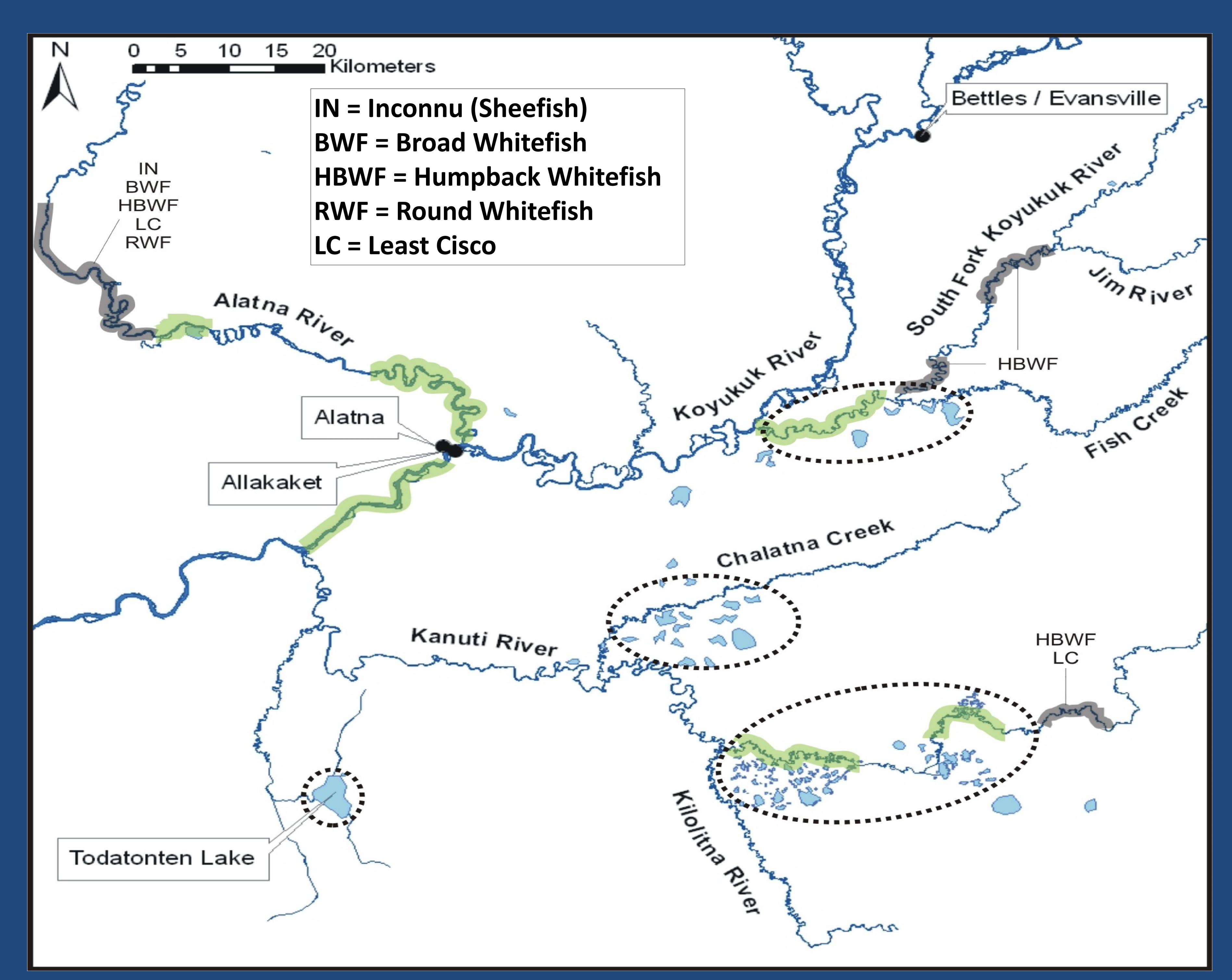
# Proposed Ambler Mining District road north of Kanuti Refuge border

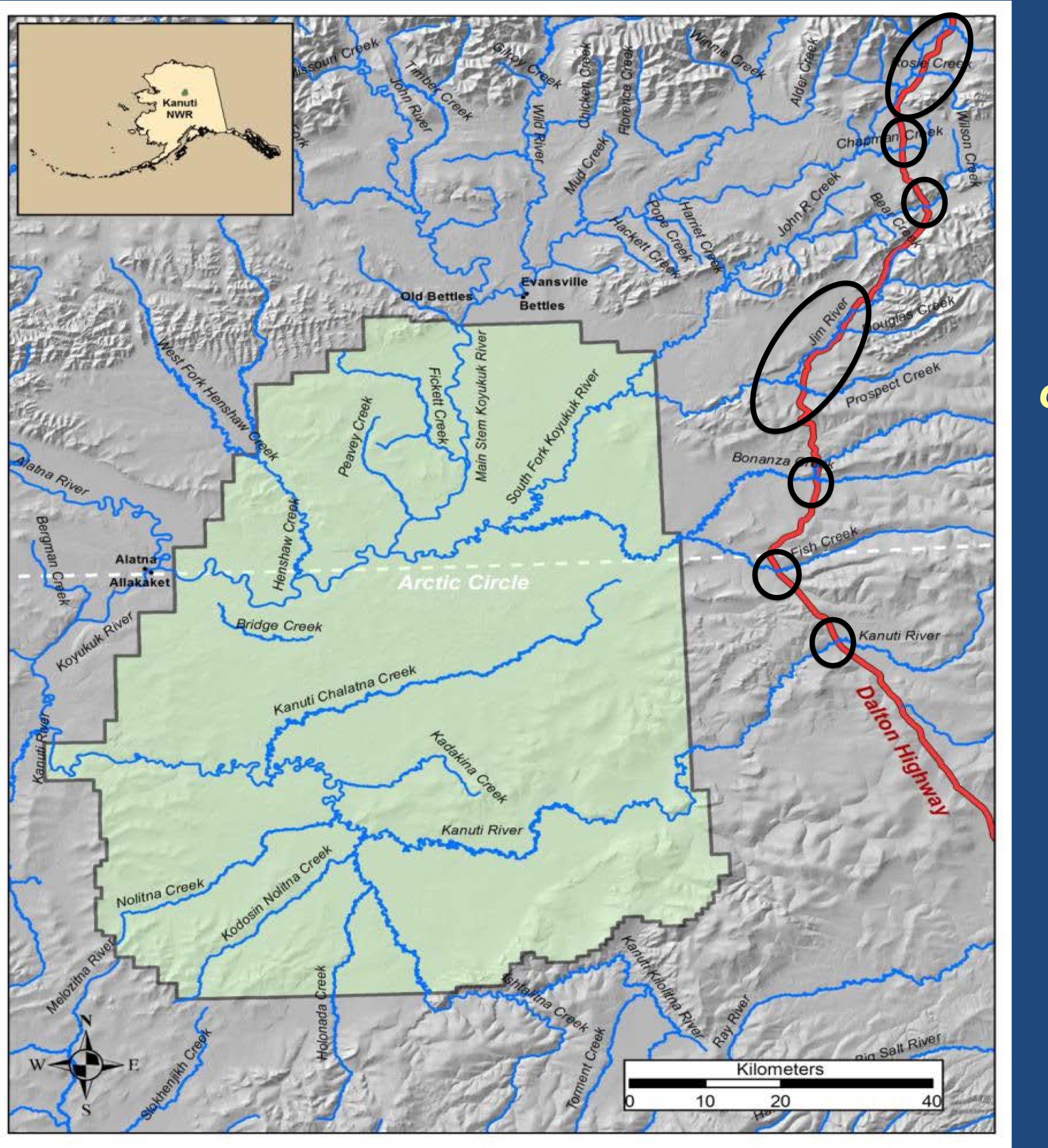







## Whitefish spawning, feeding, and over-wintering areas in the upper Koyukuk River drainage





Dalton Highway
river crossings:

possible
avenues
for spread
of invasive weeds and
contaminants




### Erosion and river/stream flow









### Fish Passage







#### Mining claim access - 25 miles from Kanuti



